

HISTORIC BRIDGE #16762 WEST HARMONY ROAD (CO. RD. 4) SEBASTIAN COUNTY

CONCRETE CONTINUOUS SLAB

CROSSES - TRIBUTARY OF CLEAR CREEK

DATE OF CONSTRUCTION – 1940

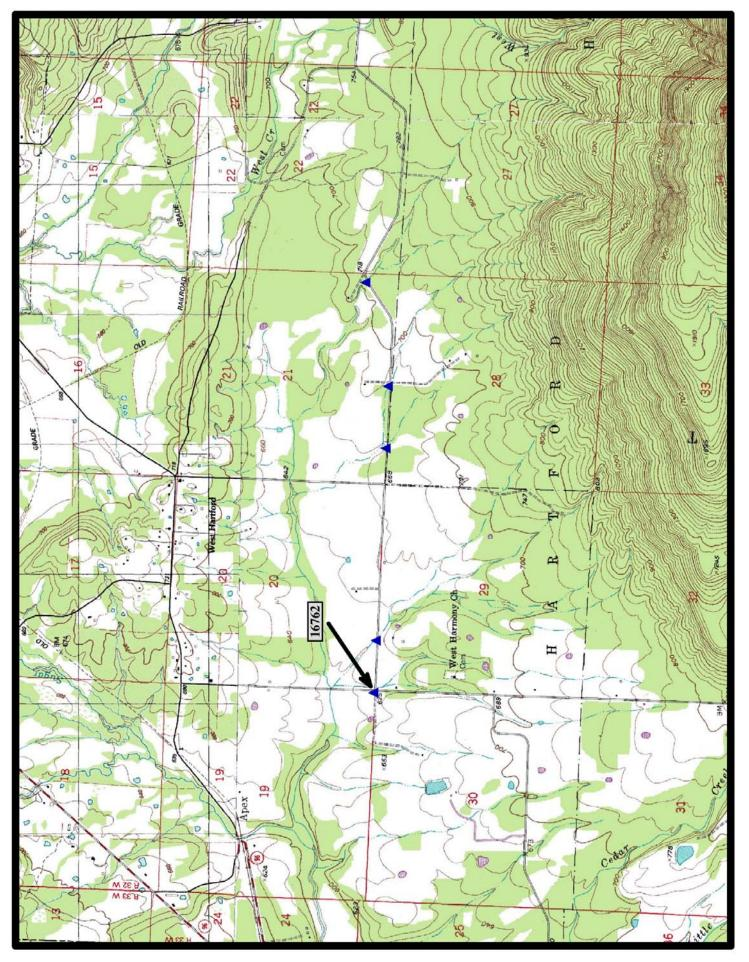
BUILDER - WORK PROGRESS ADMINISTRATION (WPA)

HISTORIC BRIDGE INVENTORY DATE - 2010

SHPO NUMBER -

HAER NUMBER -

DATE LISTED ON NATIONAL REGISTER - LAT./LONG. 34:59:26.06, -94:25:24.21





HISTORIC BRIDGE #16763 WEST HARMONY ROAD (CO. RD. 4) SEBASTIAN COUNTY

CONCRETE CONTINUOUS SLAB

CROSSES - UNNAMED CREEK

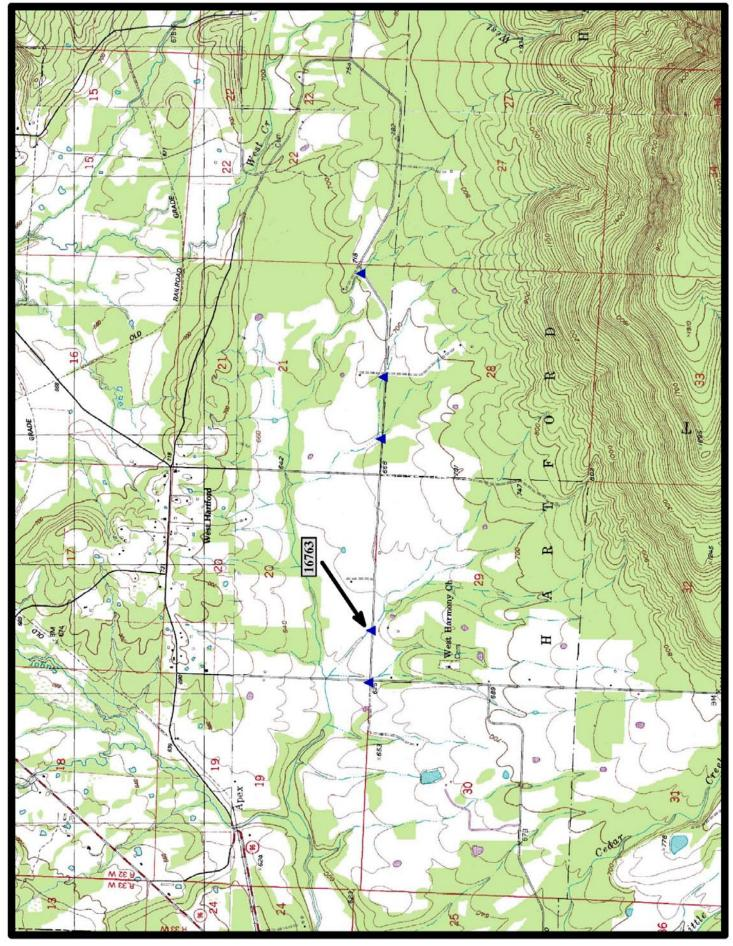
DATE OF CONSTRUCTION – 1940

BUILDER - WORK PROGRESS ADMINISTRATION (WPA)

HISTORIC BRIDGE INVENTORY DATE - 1995 SHPO Number – SB0455

HAER NUMBER -

DATE LISTED ON NATIONAL REGISTER - 5/5/1995 LAT./LONG. 34:59:25.64, -94:25:08.33





HISTORIC BRIDGE #16764
WEST HARMONY ROAD (CO. RD. 4)
SEBASTIAN COUNTY

CONCRETE CONTINUOUS SLAB

CROSSES - UNNAMED CREEK

DATE OF CONSTRUCTION – 1940

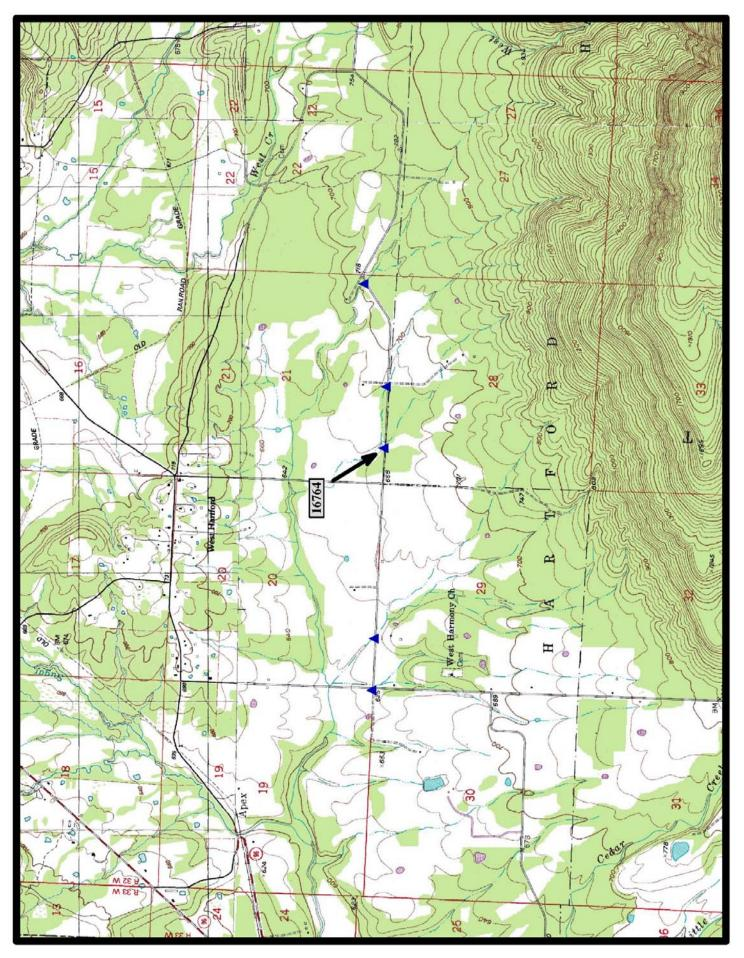
BUILDER - WORK PROGRESS ADMINISTRATION (WPA)

HISTORIC BRIDGE INVENTORY DATE - 2010

SHPO NUMBER -

HAER NUMBER -

DATE LISTED ON NATIONAL REGISTER - LAT./LONG. 34:59:23.91, -94:24:09.92





HISTORIC BRIDGE #16765 WEST HARMONY ROAD (CO. RD. 4) SEBASTIAN COUNTY

CONCRETE CONTINUOUS SLAB

CROSSES - UNNAMED CREEK

DATE OF CONSTRUCTION – 1940

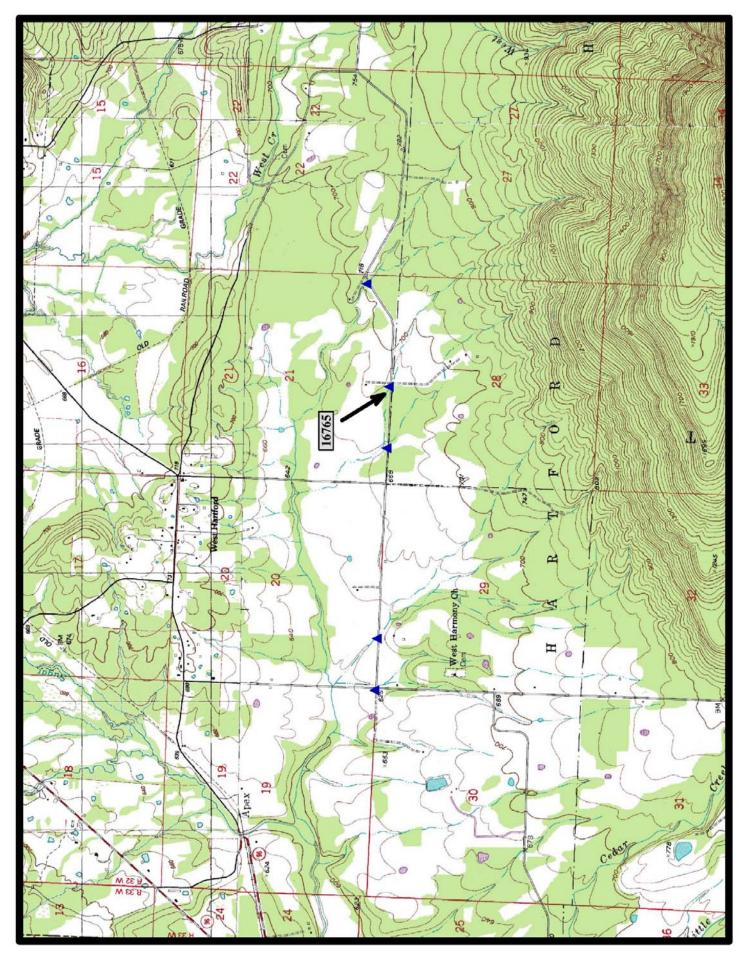
BUILDER - WORK PROGRESS ADMINISTRATION (WPA)

HISTORIC BRIDGE INVENTORY DATE - 2010

SHPO NUMBER -

HAER NUMBER -

DATE LISTED ON NATIONAL REGISTER - LAT./LONG. 34:59:23.57, -94:23:51.07





HISTORIC BRIDGE #16766 WEST HARMONY ROAD (CO. RD. 4) SEBASTIAN COUNTY

CONCRETE CONTINUOUS SLAB

CROSSES - UNNAMED CREEK

DATE OF CONSTRUCTION – 1940

BUILDER - WORK PROGRESS ADMINISTRATION (WPA)

HISTORIC BRIDGE INVENTORY DATE - 2010

SHPO NUMBER -

HAER NUMBER -

DATE LISTED ON NATIONAL REGISTER - LAT./LONG. 34:59:29.54, -94:23:19.64

